







## The ATSR SST Time Series

John J. Remedios and Karen L. Veal, EOS, University of Leicester

Acknowledgement to the AATSR QWG and the NEODC Archive Team particularly:

Gary Corlett, David Llewellyn-Jones et al., EOS, U. Leicester

Andrew Birks, Chris Mutlow, Dave Smith, Brian Maddison, Matt Pritchard, Jack

Abolins et al., RAL

**Chris Merchant, Edinburgh** 

Roger Saunders et al., Met. Office

Philippe Goryl et al., ESA

**Hugh Kelliher, Space Connexions** 













### ATSR and Sea Surface Temperature records

- Skin SST is the fundamental quantity derived from the thermal (ocean) radiances measured by the ATSR instruments
- Skin SST drives the outgoing longwave radiation, along with the atmosphere.
- Skin SST is the boundary condition for the atmosphere, i.e., it is the interface temperature for ocean-atmosphere exchange of thermal heat fluxes and trace gases.
- Skin SST can be related to other "classes" of SST which are important for historical climate records, e.g., sub-surface temperatures measured by buoys.
  - Currently, the Essential Climate Variable (ECV) is "bulk" temperature.







### The (A)ATSR mission from an SST perspective

#### ATSR-1

- Launched July 1991; data until May 1996
- Mount Pinatubo eruption June 1991 a major influence on the early time series.
- 3.7 µm channel failed May 1992 so only 2 channel dual-view from that date
- Other issues: pickup noise from cooler; detector temperate

#### ATSR-2

- Launched April 1995; data until Feb 2008
- Scan mirror failure December 1995 to July 1996; ATSR-1 data available (for this analysis until end March)
- ERS-2 Gyro failure in January 2001
- Mid-January to mid-February 2001 no data; data distributed to June 2003

#### AATSR

Launched March 2002; Data from August 2002









### (A)ATSR data - Version 2

- First consistent processing of ATSR-1, ATSR-2, and AATSR data
- Coefficient based approach as first implemented for the ATSR-1 approach but coefficients refined to be much more robust to stratospheric aerosol (Merchant et al, 1999)
- Improved cloud detection
- Retrieval of 6 SST products
- Archive in consistent format of all ATSR data at NEODC



www.neodc.rl.ac.uk

ATSR Multi-mission Archive











#### ATSR SST Products

Retrieval	Characteristics	Issues
Night Dual 3 channel	Dual.Can use 3.7 μm channel;	Clouds – no visible channels
Night Nadir 3 Channel	Not dual but still 3.7 μm	Clouds – no vis. Use dual-view clouds etc.
Day Dual 2 Channel	Dual but no 3.7 μm channel	
Night Dual 2 channel	Dual but no 3.7 μm channel	Clouds – no vis.
Day nadir 2 Channel	The most limited retrieval: no dual, no 3.7 μm	
Night nadir 2 Channel	The most limited retrieval: no dual, no 3.7	Clouds - no vis. Use dual-view clouds etc.







#### Global mean SST time series

- Gridding to level 3
  - (A)ATSR version 2 Level 2 spatially averaged SST products, binned to level 3, 10 arc minute "daily" averages.
  - Data are separated into day and night
  - Data are "quality" filtered using dual-nadir SST differences
     [cold limit applied everywhere; warm limit > 30° latitude]



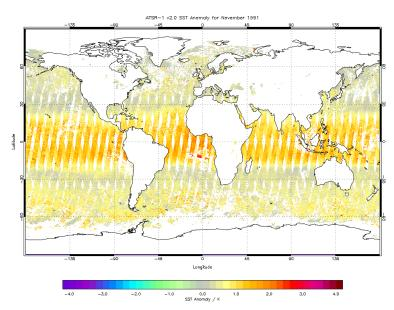




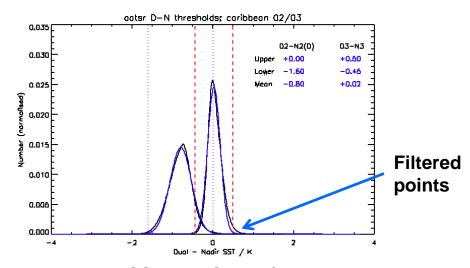


### Dual-nadir filtering

- Difference between dual and nadir SST tells us about residual atmosphere errors (+instrument and retrieval errors)
  - Clouds
  - Mt Pinatubo aerosols (volcanic in the stratosphere)
  - Tropospheric aerosols: Saharan dust [ASDI Good et al, submitted, 2009]



DUAL-NADIR SST; ATSR-1; 11/91



**DUAL-NADIR SST; AATSR; 02/03** 









#### Global mean SST time series

- This talk data from 1994 onwards; cloud-clearing during Pinatubo (our method; consistent sampling)
- All time series are constructed from:
  - Monthly data sets on a 5 degree lat/long grid.
  - Requires valid days at a grid point for a monthly average
  - Global/regional time series use only grid points where all monthly points are valid; area weighted average.
  - Anomalies with respect to Reynolds climatology (1971-2000)

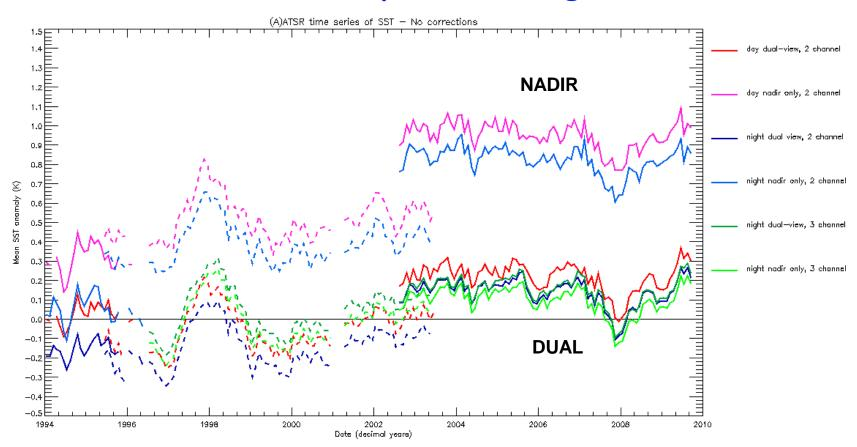








# V2 global time series: no bias corrections 6 SST products: nighttime













# Overlap periods: empirical correction of inter-instrument bias

- ATSR-1 / ATSR-2
  - (06/1995 12/1995)
  - Mean dual-2 differences: 0.13 K (day/night separately)

- ATSR-2 / AATSR
  - (07/2002 06/2003)
  - Mean dual-3 difference: 0.03 K; mean dual-2 = 0.22K (night)





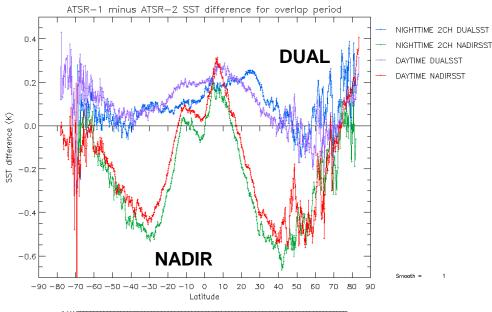


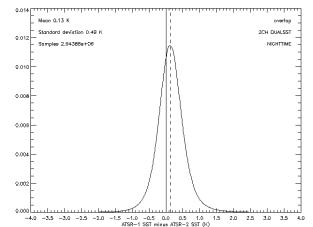




#### ATSR-1 vs ATSR-2

Retrieval	Mean	SD
Nadir day- time 2 Channel	-0.14	0.58
Nadir night-time 2 Channel	-0.22	0.57
Dual day- time 2 Channel	0.13	0.53
Dual night- time 2 Channel	0.13	0.49









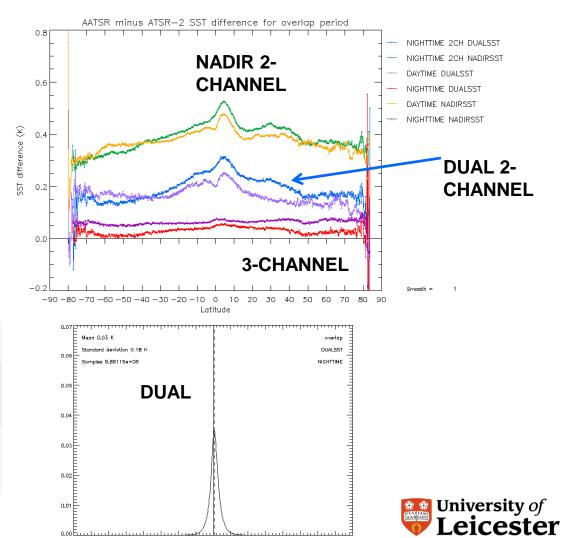






#### AATSR - ATSR-2

Retrieval	Mean	SD
Day Nadir 2 channel	0.39	0.15
Night Nadir 2 Channel	0.42	0.16
Night Nadir 3 Channel	0.06	0.11
Day Dual 2 channel	0.17	0.24
Night Dual 2 Channel	0.22	0.25
Night Dual 3 Channel	0.03	0.18

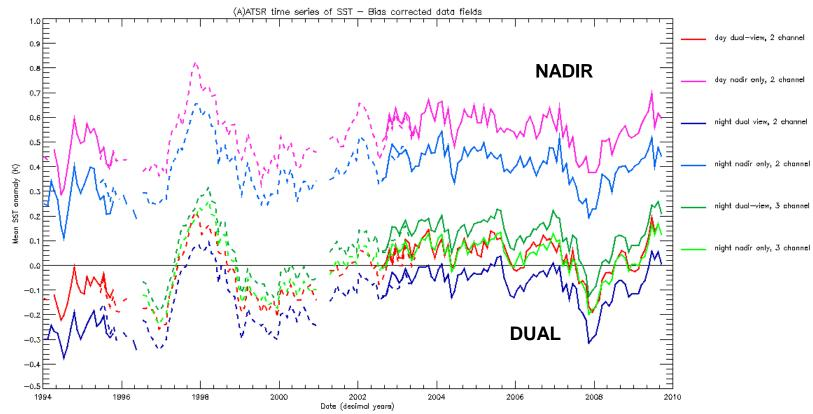








# V2 global, multi-product, bias-corrected, anomaly time series: inter-instrument bias corrections (10 arc min level) 6 SST products, nighttime





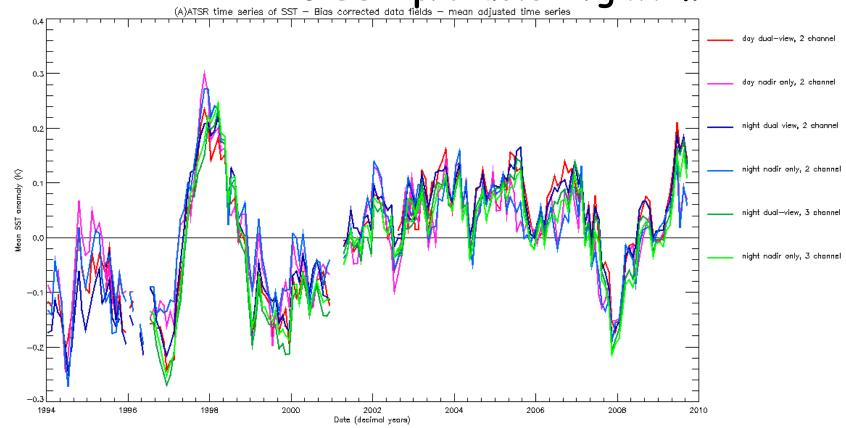








# V2 global, multi-product, mean-adjusted anomaly time series: mean-adjusted, inter-instrument bias correction 6 SST products: nighttime



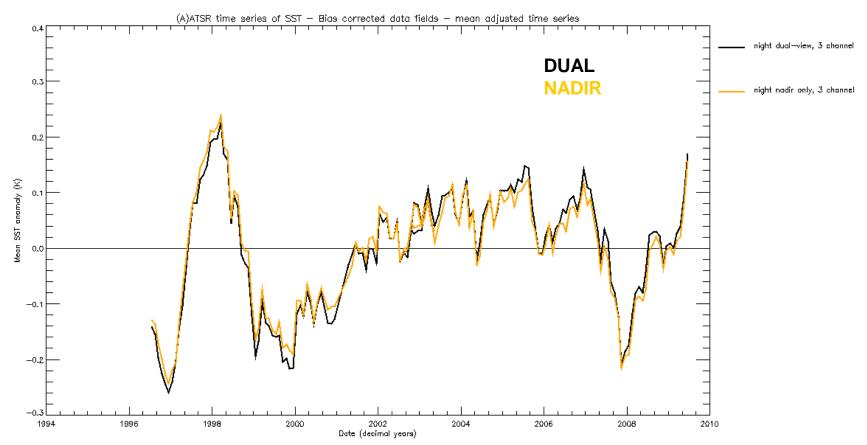








# Most accurate V2 global anomaly time series: dual-3 night mean-adjusted, inter-instrument bias correction



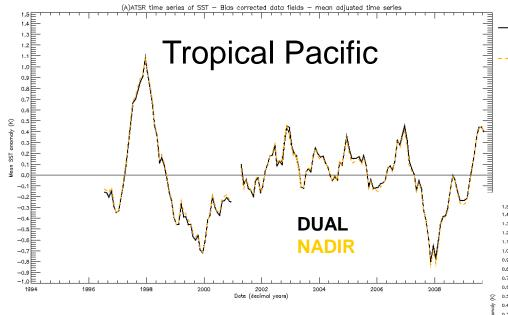






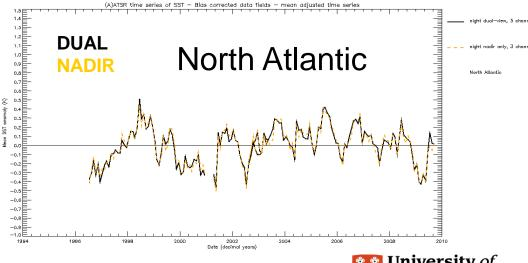


# V2 regional time series: mean-adjusted, bias correction Dual-view, 3 channel nighttime





night dual-view, 3 channel









#### Summary

- Consistent SST record in archive
- Very good relative time series particularly in ATSR-2/AATSR period with excellent agreement between D3 and N3 [Filtering has to be applied]
- Validation evidence indicates very good stability and low mean bias (not shown).
- Influence of large El Nino, recent La Nina and El Nino evident modulating the underlying trend in temperature.
- (A)RC will make further improvements to cloud clearing and retrieval bias.

The time series work has been funded by DECC (formerly Defra)





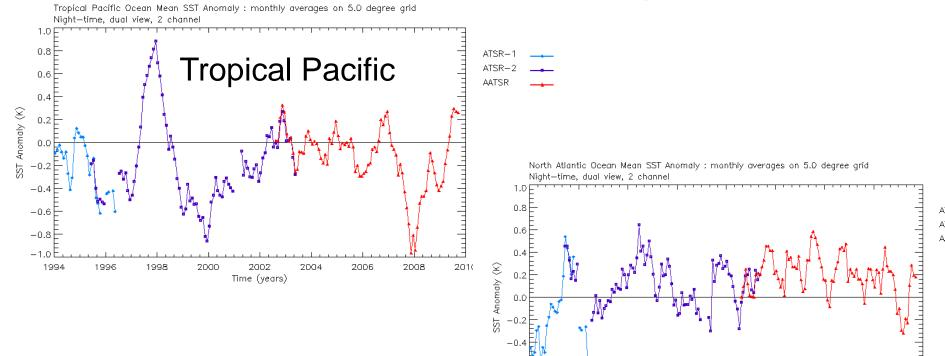


North Atlantic

Time (years)



# V2 regional time series: inter-instrument bias correction Dual-view, 2 channel nighttime



-0.6

-0.8

The AATSR multi-product, relative anomaly time series

